

The Resilience of Ruinous Futures: Color, Urbanism, and Ecology in the Post-Jim Crow South

Kofi Boone

North Carolina State University

Abstract

This paper explores the roles topography and segregation played in the development of an urban African American community in Raleigh, North Carolina. Southeast Raleigh is a historically African American neighborhood on the edge of downtown. It suffers from being in a low-lying area, poor city planning, and the legacy of residential segregation. Hurricane Fran caused flooding and damage near a forested wetland. A grassroots development proposal includes remaining in the area and creating a wetland education park for economic revitalization. This proposal emerged from non-designers and was born of the everyday casual use of the wetland as a de facto community park. The paper argues that translating a perceived community liability into a perceived strength is an example of a counternarrative. This counter-narrative challenges Raleigh's imposed power systems that have marginalized Southeast Raleigh.

Introduction



Neutral A hypothetical state of the landscape before the influence of sociocultural processes. All points on the surface of the paper (the plane) are on the same level.



Founding Human uses and systems adapt to ecological processes. Socio-cultural factors like race, class, and power distribute people and resources inequitably.



Segregation Policies of residential apartheid link race and topography; geographic inequities are imposed. Blacks in low lying areas suffer increased flood risk.



Resistance Communities organize to resist policies and pursue community empowerment; definition continues, this geographic inequities are challenged and redefined. self-defined.



New Neutral The dialogue between imposition and selftime on a landscape with the marks of inequitable urbanism.

Figure. A metaphor for the coincidence of race and topography

The urban landscape is a medium for communicating identity and societal roles. This context offers a palimpsest of layered consequences; decision-making revealing clear and hazy notions of race, class, power, and identity. Urban areas in America emerged from incremental decisions that eventually coalesced into buildings, streets, utilities, and open spaces. The overall trend of American urbanization involved unbuilt landscapes being transformed by the perceived and real needs of people, commerce, and public memory. The environment contains traces of the imposition of identities, as well as articulations of self-definition.

[2] In the American South, the history of urban landscape transformation includes references to different collective identities. Examples are the

3

physical manifestations of racial conflict, resulting in inequitable urbanism,

and disparities between Whites and African Americans.

[3] African Americans began their American experience enslaved. Later,

segregation policies, here called "Jim Crow" laws, continued to impact

qualities of African American communities well into the twentieth century.

The aftermath of the Supreme Court decision Plessy v. Ferguson, and the

disastrous pursuit of "separate but equal" facilities for Whites and African

Americans led to separate and unequal opportunities favoring White

Americans at every turn. The negative impacts of this inequity led to *Brown*

v. Board of Education, the seminal Supreme Court decision that overturned

segregation laws across the country.

[4] In addition to disparities in access to facilities, race impacted inequities

in urbanism between White and African American residents in southern

cities. However, identifying mechanisms that perpetuate inequities between

the urban experiences of White and African Americans in southern cities is

an emerging field. The Environmental Justice Movement, a grassroots,

activist-based effort led by people of color, offers a compelling argument

that African Americans and people of color bear a disproportionate burden of

human and environmental health impacts (Liu). People of color, irrespective

of class, are more likely to live near toxic and noxious facilities than White

InTensions Journal Copyright © 2009 by York University (Toronto, Canada)

people. People of color are less likely to live near environmental benefits like

parks and open space than White Americans. People of color suffer more

health risks associated with proximity to toxics as well as lack of access to

open space than White Americans. Environmental justice scholars identify

unequal environmental protection under the law, a remnant of

institutionalized racial inequities, as one of many causes of this phenomenon

(Bullard).

[5] How did communities of color so consistently become home to a

disproportionate number of toxics and environmental hazards? Why aren't

they places that are well served by environmental "goods" like parks and

open space? In the face of concurrent advances in equity in other areas

(employment, mobility, education), why is the physical fabric of the

community itself so resistant to patterns of equitable urbanism? And how

have communities of color responded to these trends?

[6] This paper explores these questions by describing the overlay of *two*

patterns in southern American urbanism. One pattern is physical

development responses to topography (elevation and landform). The other

pattern is long-term racial segregation. The paper reviews literature on

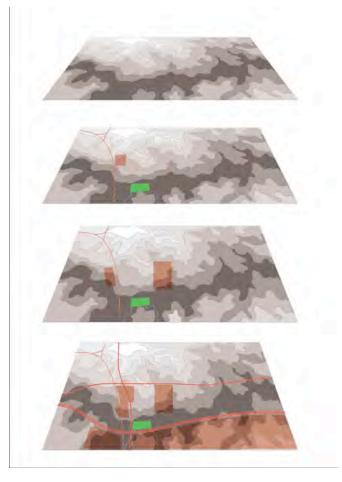
trends across the southeastern region of the United States and connects

these broader trends to examples of urban impacts in a specific African

InTensions Journal

American community in Raleigh, North Carolina. Finally, the paper describes the efforts of Partners for Environmental Justice (PEJ) in Raleigh. PEJ emerged in the aftermath of widespread flooding after Hurricane Fran. This flooding occurred adjacent to a forested wetland in predominately African American Southeast Raleigh. PEJ is cited as an example of how everyday experiences with a wetland by African American residents fueled a successful proposal for a wetland education park. This proposal represents a counter-narrative to those identities historically imposed by Raleigh's power systems.

Urbanism and Topography in Southern Towns



PRESENT DAY

There is more than 40 feet of elevation change Higher elevations are lighter (state capital) Lower elevations are darker (Walnut Creek)

1867

Water treatment plant located in Southeast Raleigh Rail based industries emerge. The red area identifies developed areas. The green area indentifies the future location of the Rochester Heights community.

1950

Increasing numbers of industrial uses present State prison proposed (constructed after 1950)

SITUATION

Inactive industrial sites are contaminating land that I-40 embankment restricts floodwater movement Suburban growth eliminates pervious surfaces

Figure. Nuisance and noxious land uses correlate with landform in Raleigh 1867-2004

InTensions Journal Copyright © 2009 by York University (Toronto, Canada) Issue 2 (Spring 2009) ISSN# 1913-5874

6

The Piedmont region is a hilly zone that is also the most densely populated area on the American east coast. This region is home to Raleigh, North Carolina and the community in focus. Inland southern towns, like Raleigh, reflect how perceptions of landform and elevation become urban form. Locating towns in the rolling topography of the Piedmont immediately placed an economic premium on higher and well-drained land for plantations and agricultural land. Low-lying and poorly drained areas were less desirable due to their lack of agricultural utility, as well as the perception of wetlands being dangerous and unhealthy places. An even higher premium was placed on high ground that was easily connected to trade routes, and these routes established the locations of major roads, business districts, and public markets. As southern economies transitioned from agriculture manufacturing, the most arable lands closest to town and city centers came to have denser and more diverse uses. Low-lying areas that were "downwind" or "downstream" were generally reserved for noxious land uses. Town dumps, outflows from sewers, and eventually wastewater treatment facilities and prisons, gravitated to "the bottoms."

[8] Raleigh is a useful illustration of these regional dynamics. The city was founded in 1792 as a state capital on land purchased from wealthy plantation owners. The state capital buildings, located in the center of the city, occupy the highest point on a ridge between two creeks. Crabtree

InTensions Journal Copyright © 2009 by York University (Toronto, Canada) Issue 2 (Spring 2009) ISSN# 1913-5874

7

Creek and Walnut Creek border the northern and southern edges of the site

respectively (City of Raleigh). The major east/west streets, Hillsborough and

New Bern, were named and aligned as literal connections to the towns of

Hillsborough and New Born. Raleigh's roads follow ridges and still serve as

important urban corridors. Noxious uses (in their day) including the town

dump and original city waterworks were located downstream.

[9] Accretion of like uses occurred in the low-lying areas of Walnut Creek

throughout the twentieth century, areas which were located outside the

southern boundary of Raleigh until the mid-twentieth century. What began

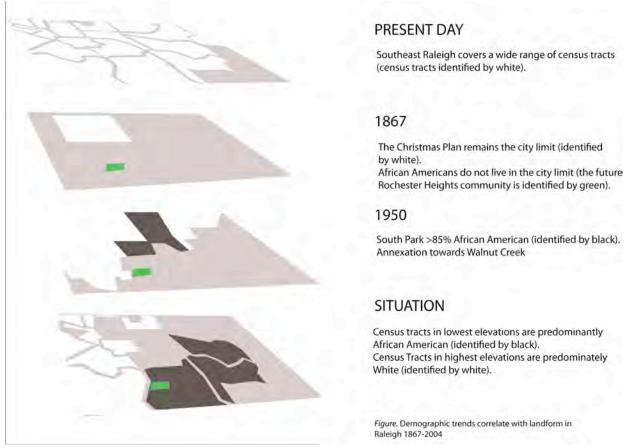
as the location of the city dump and some rail-oriented uses, turned into a

site for large industrial corridors, broader utility rights of way, and a prison.

In the same way that high ground enabled the development of high-value

uses, the low-lying areas attracted a critical mass of low-value uses.

Residential Segregation in Southern Towns



Southern American colonies were dependent on slave-based economies. In many cases, enslaved Africans were integrally connected to the life of colonial-era towns. African Americans were never more interspersed geographically with White Americans in the South than during slavery. However, slave villages were clearly inferior to plantation homes and the settlements of wealthy White landowners. Federal, state, and local laws applied oppressive control over the movement, dwelling, and non-

plantation work of slaves. Informal social mores were often enforced with

violence.

[11] After the end of the Civil War, Reconstruction allowed recently free

African Americans to participate in most aspects of American life. African

Americans were able to buy land, build institutions, and develop new

settlements. However, this period came to an end with The Compromise of

1877. The ensuing era, Restoration, was a reversion to complete economic,

political, and social subjugation of African Americans.

[12] Urban African Americans were caught geographically between the need

for proximity to city-based economic opportunity and a complete reneging of

opportunities to buy land and pursue development outside of strict

boundaries. This meant that African American communities were forced to

develop at the margins of existing urban areas, often occupying the

landscapes least desired by wealthy White Americans. This included low-

lying and environmentally challenged areas.

[13] In the civil rights era, particularly in the aftermath of *Brown v. Board*

of Education (sometimes referred to as "The Second Reconstruction") African

Americans in the South enjoyed unprecedented economic and political

opportunities. However, in urban areas, this increase in opportunity occurred

InTensions Journal

10

at the same time that American urban policy favored "urban renewal,"

popularly termed "Negro Removal" (Fullilove). Slum clearance, freeway

construction, affordable housing construction, and anti-urban patterns

eroded the fragile community fabric of communities as a result of, and

followed the path of least little political resistance. African American

communities, with comparatively low political and economic power, were

often the disproportionate victims of urban renewal policies.

[14] Racist lending policies discouraged African American residential

mobility. These practices simultaneously enflamed prejudice in White

communities and frustration in African American ones. The results included

lower mobility of African Americans, as well as more isolation of the African

American underclass.

[15] As Raleigh expanded to cover part of what is currently Southeast

Raleigh, streetcar suburbs emerged in various parts of the city, South Park

being the "separate but equal" African American development. This

neighborhood, complimented by Chavis Park and Chavis Heights public

housing, formed the backbone of what was then known as "culture town."

The area received this moniker in part due to segregation; African American

graduates of Shaw and Saint Augustine's, as well as faculty, staff, and

students, lived within walking distance of these two black colleges and

InTensions Journal

11

exhibited a more refined set of social norms and activities than those

thought by White Americans to be associated with African Americans (Crow,

Escott, and Hatley).

Inherited Ecological Debt and Residential Apartheid

Thomas Shapiro has identified a key pattern describing the "wealth

gap" between White Americans and African Americans. White Americans

receive more inherited wealth than African Americans. This enables more

White Americans to purchase their own homes, pay for college, or invest at

much higher rates than African Americans. Shapiro argues that the wealth

gap is correlated to the lack of African-American equity-based wealth. Taken

conversely, African Americans suffer from the burden of an inherited lack of

equity, and couched in the terms of lost opportunity costs, this translates

into inherited debt.

[17] Landscapes in the hearts of southern towns that are relatively clear of

environmental constraints have historically enjoyed a similar benefit. Over

time, these properties are generally more developable, re-developable, and

inherit benefits associated with their proximity to desirable entities. These

areas have higher property values and are overwhelming owned and lived in

by White Americans.

InTensions Journal

Copyright © 2009 by York University (Toronto, Canada)

Issue 2 (Spring 2009) ISSN# 1913-5874

12

[18] By contrast, marginal landscapes at the edge of southern towns with

environmental constraints have few economic benefits. Over time,

particularly in low-lying areas, these landscapes suffer from less contiguous

developable areas, the accretion of noxious land uses, lack of transportation

infrastructure, and few utility corridors. These areas suffer from lower

property values and are overwhelmingly African American neighborhoods.

[19] The challenge of developing in low-lying areas dominated by a

concentration of undesirable infrastructure and land uses constitutes an

inherited ecological debt. As declining sites of industrial use become

polluting brownfields, and global warming elevates the environmental risks

associated with living in low-lying areas, inherited ecological debt articulates

a need for a comprehensive look at the range of constraints preventing

sustainable urban patterns in challenged areas.

[20] Robert Bullard highlights the pattern of residential segregation in

environmentally degraded areas as a key contributor to environmental

justice issues faced by people of color in cities. Bullard refers to this pattern

as "Residential Apartheid" (Jaret, Ruddiman, and Phillips), recalling policies

specifically designed to disenfranchise people of color. He is also eliciting a

visceral response to the connotation of the term, calling attention to an

InTensions Journal

under-reported trend that is locking people into environmentally harmful situations.

PRESENT DAY

Southeast Raleigh spans Walnut Creek and I-40. Rochester Heights is between Walnut Creek and I-40. Hurricane Fran flooding devasted Rochester Heights (identified by red).

1867

Compact city form.

Dark green areas are forests.

Light green areas are wetlands.

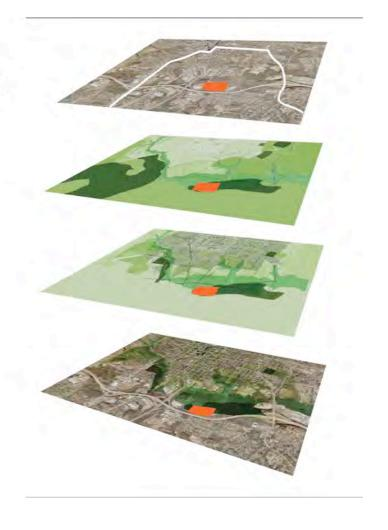
1950

City boundary does not include Southeast Raleigh. Dark green areas are forests. Agriculture is still near downtown.

SITUATION

Suburban form surrounds Southeast Raleigh. Forests and wetland fragmented or removed.

Figure. Situating Rochester Heights and Southeast Raleigh, 1867-2004



[21] Combined, inherited ecological debt and residential apartheid disproportionately impact African Americans living in southern towns. On one hand, the accretion of environmental hazards in low-lying areas negatively impacts environmental and human health (Schrader-Frechette). On the other hand, residential apartheid immobilizes working-class and poor African Americans, severely limiting their residential choices. The persistence of

14

these two factors, cast in patterns of topography and demography,

represents a critical urban issue challenging the sustainability of twenty-first

century southern towns. The lack of a coordinated strategy to overcome

both issues constitutes a resilient and dysfunctional future for inequitable

urbanism.

A Dialogue Between Imposed Identity and Self-defined Identity

There is a litany of external forces imposing debilitating patterns of

development on urban communities of color in southern towns. But as

people of color struggle with spaces of imposed identities and potentials,

there is a parallel process of self-definition taking place. Broadly speaking,

the legacy of race in the landscape resulted in the imposition of collective

identities and contributed to inequitable urbanism between African

Americans and White Americans. This is the existing narrative informing land

use decision-making in areas like Southeast Raleigh.

[23] However, communities of color have struggled to develop counter-

narratives that reflect their own sense of agency. Far from utopian, some

visions of change in these communities directly address, even embrace, the

very same liabilities heightened by narrow racial politics.

*In*Tensions Journal

Copyright © 2009 by York University (Toronto, Canada)

Issue 2 (Spring 2009) ISSN# 1913-5874

15

[24] An example of this process lies in the historical role played by of the

African American church. In addition to worship, the African American church

has served and continues to serve as a broader repository of cultural

traditions. Christian worship was imposed on African Americans, but within

that construct, they were able to self-define, innovate, and pursue resistance

movements and liberation strategies. The duality of both accepting an

imposed identity, and subverting it to serve self-defined and empowering

ends, is an important compliment to the narrative of the broader urban

challenges faced by communities of color in the South. Validating this dual

process acknowledges a more nuanced and dialogic relationship between

African Americans, White Americans, and others involved in the future of

southern urbanism. A narrative that celebrates the self-defined identities of

communities in addition to their struggles with external impositions suggests

a wider range of potential strategies and solutions.

[25] The implications of this shift in urbanism can be found in the story of

Partners for Environmental Justice (PEJ). The Raleigh-based organization

was formed in 1996 in response to Hurricane Fran, which induced flooding of

the Rochester Heights neighborhood. It is appropriately ironic that Rochester

Heights, the first post- war African American housing development, was built

on some of the lowest elevations near downtown. It is located along Walnut

Creek wetland, the largest forested wetland near downtown. In the 1950's,

InTensions Journal

16

Heights. PEJ argues that the surrounding land pattern (at the time of the

farms and low-density residential development surrounded Rochester

neighborhood's founding) allowed for better management of flood events:

larger pervious areas to allow for storm water infiltration and few barriers to

storm water flow into Walnut Creek.

[26] Over time, the I-40 (North Carolina's interstate highway) was

constructed on an embankment, creating a dam forcing stormwater to

remain in the neighborhood (between the creek and the freeway) for longer

periods of time. Rapid urbanization at the neighborhood's boundaries

eliminated surrounding pervious surfaces, increased roads, rooftops, and

sewers, and greatly increased the rate and amount of stormwater runoff

heading into Walnut Creek.

[27] The intensity of Hurricane Fran overwhelmed an upstream dam at Lake

Raleigh and the water rushed into Rochester Heights. The constraint of the

freeway embankment, as well as the flow from surrounding communities,

extended the period when Rochester Heights was underwater. During the

same period, a predominately White community flooded as well. Tom Fetzer,

the mayor of Raleigh, agreed to fund sewer improvements in the White

community immediately. However, the City of Raleigh asked residents of

InTensions Journal

Copyright © 2009 by York University (Toronto, Canada)

Issue 2 (Spring 2009) ISSN# 1913-5874

17

Rochester Heights to pay higher water and sewer fees to correct a flood

issue that was not their fault (Exploris Middle School).

[28] These issues sparked the formation of PEJ, Partners for Environmental

Justice, a multi-racial organization. Dr. Norman Camp, the director, is an

educator, organizer, and environmentalist. He and PEJ were able to leverage

a range of connections and to enlist participants and advocates with unique

skills to the cause. From university settings, they were able to recruit

technical experts to offset city expertise on stormwater and development

issues. From faith-based participants, PEJ was able to tap into a network of

churches and influential pastors to build community awareness and apply

broad-based political pressure. Through interaction with local schools, they

were able to engage students from across the city in site visits of Walnut

Creek and studies of the environmental issues associated with it. A cultural

imperative emerged through this organizing: despite the legacy of the racial

politics associated with the neighborhood, the health of the neighborhood

was understood to be important to the health of the city. PEJ successfully

convinced the City of Raleigh to drop the assessment and improve the

overwhelmed stormwater infrastructure. But PEJ went further.

[29] Building on his memories of using Walnut Creek for recreational

activities as a child, Dr. Camp initiated another proposal. The forested

InTensions Journal

wetlands were commonly viewed as an undesirable environmental constraint. They were undervalued due to their location in an African American neighborhood and a broader lack of environmental awareness. But from another perspective, the wetlands had high ecological value, supporting wildlife habitat, improving water quality, and providing needed respite from the urban environment. Places like Walnut Creek wetlands were becoming increasingly rare in a rapidly urbanizing region. What was previously seen as an environment with little "value" was redefined for community benefit (Camp).

[30] PEJ pursued the designation of Walnut Creek wetland as a city park. They also pursued funds to establish a Wetland Education Center on site. In Dr. Camp and PEJ's view, the city could potentially overcome its detachment and ignorance of Southeast Raleigh community issues by joining in the preservation, stewardship, and design of a redefined community asset (Partners for Environmental Justice). Walnut Creek was repositioned as the community's greatest historical liability to its greatest strength. PEJ envisioned the wetland as an ecology-centered economic engine for community development. The demand to visit and use the park could leverage public infrastructure improvements connecting the park to the rest of the city. Walkable streets, greenway development, and other tools could give a level of activity and stability to key corridors throughout the

19

neighborhood and attract private development. And finally, studies of the

wetland by school groups could enhance student performance and natural

sciences curriculum. With these arguments, PEJ successfully lobbied for a

bond issue that is currently funding the development of the Wetland Park

and Wetland Education Center.

[31] PEJ represents a contemporary model for overcoming the resilience of

ruinous futures in urban African American southern neighborhoods. Although

born of racist disparities in urban form, topography, and demography,

current efforts are extending beyond simple stereotypes. They are

simultaneously exploiting the political opportunity to attack a legacy of racial

segregation and going beyond it. PEJ is on the cusp of delivering spaces,

once indicative of second-class urban patterns, and now transformed into

cutting- edge environmental, educational, and community development

opportunities. African Americans, and other groups historically excluded

from environmental action, are finding cultural relevance in interpreting their

experiences through natural features for community benefit. Multi-racial

coalitions are forming, not to reinforce the previous boundaries of

segregated neighborhoods, but to support new boundaries that transcend

neighborhoods. Collectively, these actions are countering the imposed

negative connotations of low-lying areas with a positive affirmation of

ecological stewardship, and cultivating relationships in service to a redefined

InTensions Journal Copyright © 2009 by York University (Toronto, Canada) Issue 2 (Spring 2009) ISSN# 1913-5874 and self-defined community represents the potential of a visionary southern urban future.

Works Cited

- Bullard, Robert, ed. *Unequal Protection: Environmental Justice and Communities of Color*. San Francisco: Sierra Club Books, 1994. Camp,

 Norman. Oral history interview by author. Mar. 13, 2008.
- City of Raleigh. A City in the Park. 1977.
- Crow, Jeffrey J., Paul D. Escott, and Flora J. Hatley. *A History of African Americans in North Carolina*. Raleigh, NC: Office of Archives and History, 2002.
- Exploris Middle School. *The Walnut Creek Oral History Project: Where People*and Wetlands Matter. Student interviews of Partners for Environmental

 Justice members. 2006
- Fullilove, Mindy Thompson. *Root Shock: How Tearing up City Neighborhoods*Hurts America, and What We Can Do About It. New York: Ballantine
 Books, 2004.
- Jaret, Charles, Elizabeth P. Ruddiman, and Kurt Phillips. "The Legacy of Residential Segregation." Ed. Robert Bullard, Glenn S. Johnson, and Angel O. Torres. *Sprawl City: Race, Politics, and Planning in Atlanta*. Washington DC: Island Press, 2000.
- Liu, Feng. *Environmental Justice Analysis: Theories, Methods, and Practice*.

 Washington, DC: CRC Press, 2000.
- Partners for Environmental Justice. Walnut Creek 2000: Urban Wetland Educational Park. Raleigh, NC: Partners for Environmental Justice,

2002.

- Schrader-Frechette, Kristin. *Environmental Justice: Creating Equality, Reclaiming Democracy*. New York: Oxford University Press, 2002.
- Shapiro, Thomas M. *The Hidden Costs of Being African American: How*Wealth Perpetuates Inequality. New York: Oxford University Press,
 2005.